

OSM Sri Lanka

OSM Foundation Community Anuradha Rajanayake October 26, 2023

Agenda

01. History of **OSM** Sri Lanka

02. Before 2016 Situation

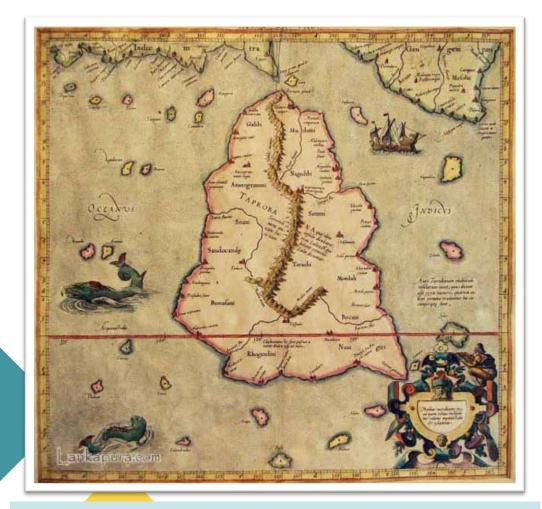


03. Early Stages Community Activities

04. 2020 To present

05. What's Next?

History of OSM Sri Lanka






Ptolemy's world map of Ceylon, first century CE



History of OSM Sri Lanka


- ☐ Before 2016
- ☐ Early Stages of the Community Engagement 2016 2019
- ☐ From 2020 present



Before 2016

- ☐ More individual Activities
- ☐ Less or No Group Activities
- ☐ Less use of Tools &

Techniques



Early stage of Community Engagement (2016 – 2019)

- ☐ Increased the Individuals' Contribution
- ☐ Officially initiated several projects to map exposure elements.
- ☐ Uses iD Editor, JOSM and other tools to map features
- ☐ Increased group activities
- ☐ Increased involvement of the government officers in the relevant organization. (DMC, NBRO and other organizations)



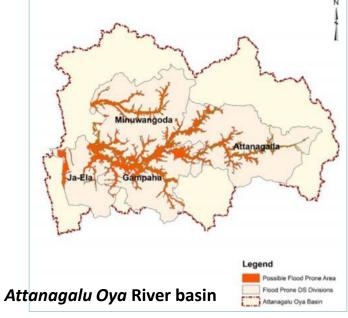


Early stage of Community Engagement (2016 – 2019)

- ☐ Mapping road and infrastructures for Disaster Preparedness and resilience based in the *Attanagalu Oya* River basin.
- ☐ Sri Lanka Floods: *KELANI River Basin* (western, central and eastern)
- ☐ Landslide area mapping Aranayake, Sri Lanka
- ☐ Heaviest flood event 2017 Matara, Sri Lanka

Community Landslide Risk Mitigation Project in Sri Lanka – in

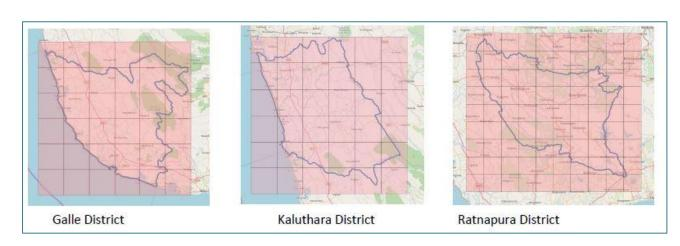
Badulla District





- ☐ Exposure Mapping Project Covered 3 Districts including 100 Grama

 Niladri Divisions
- ☐ Training Programs for Government Officers
- ☐ Training Programs for University Students
- ☐ Change/ Added new modules into Universities' course modules
- ☐ OSM Mentor Programs
- Booster Grant Project Ongoing
- ☐ OSM GURU Programs (3 OSM Members from Sri Lanka)
- **☐** YouthMapperChapters 4 Universities



☐ Disaster Exposure Mapping Project In Kalutara, Ratnapura, Galle Districts in Sri Lanka - 2020







- ☐ OSM Training Programme Booster Grant Project
- Sri Lanka





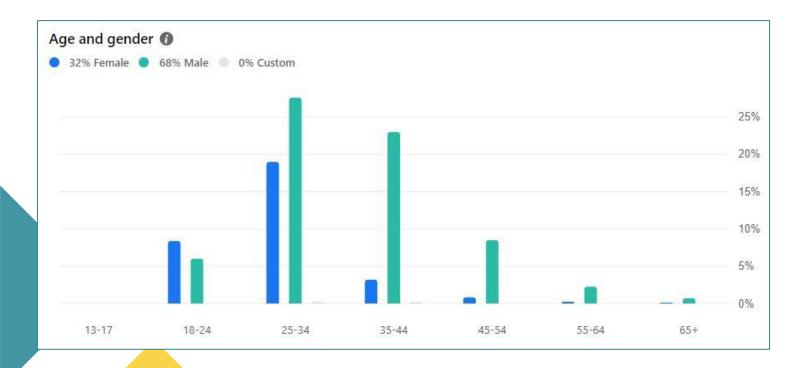


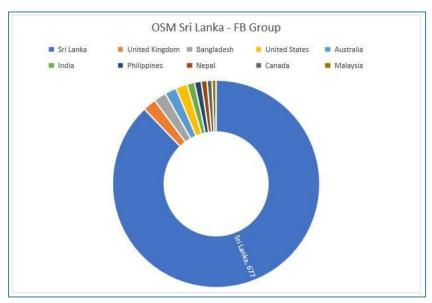


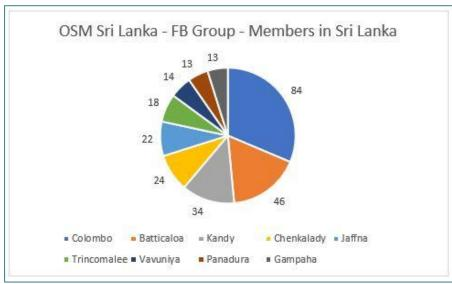
- ☐ OSM Training Programme Booster Grant Project Sri Lanka
 - Eastern University of Sri Lanka
 - Sabaragamuwa University of Sri Lanka
 - Rajarata University of Sri Lanka
 - University of Sri Jayewardenepura
 - University of Peradeniya
 - South Eastern University of Sri Lanka
- ☐ Youth mapper chapters in Sri Lanka
 - Eastern University of Sri Lanka
 - South Eastern University of Sri Lanka
 - University of Sri Jayewardenepura

Statistics

☐ Facebook "OSM Sri Lanka" - https://www.facebook.com/groups/osmsrilanka

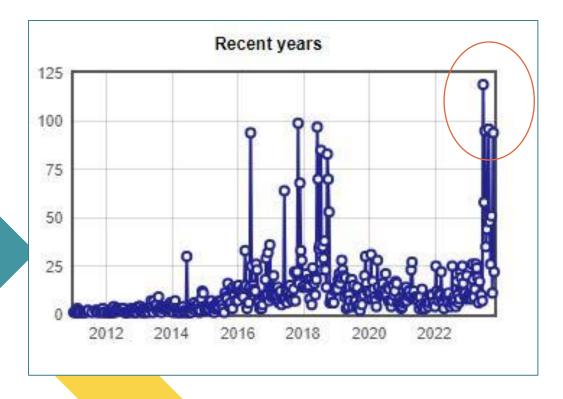


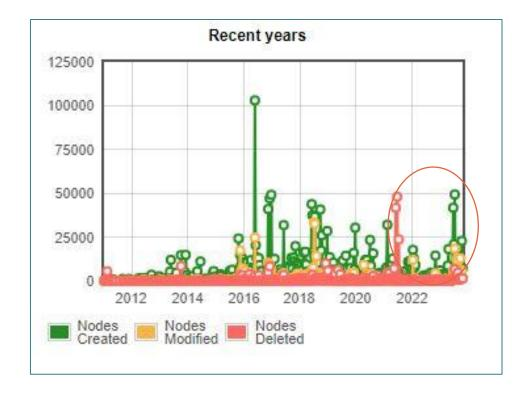




Statistics


☐ Member Registration & Activities – based on OSMStats - https://osmstats.neis-one.org/?item=countries&country=Sri%20Lanka&date=1-11-2022





What's Next

- ☐ Formalizing OSM Sri Lanka Community
- ☐ Readiness of the active Voluntary Team (most available 500 OSM SL) to support any emergency mapping (Local & International)
- ☐ Support to increase students research
- ☐ Online Awareness Programs (Chat hour)
- ☐ Educational Programms (Schools, University, Government officers)
- ☐ Organizing National & International Conferences



Thank you

anuradha.br@gmail.com